



FOR SALE \$2,550,000

1715 Bowmans Farm Road, Frederick, Maryland 21701

Bowmans Farm

Bowmans Farm Road is a 31 +/- acre lot ready for redevelopment. Zoned light industrial, the property's easy access location and topography make it an excellent site for a variety of uses, including commercial contractors, manufacturing, vehicle storage and flex space buildings.

- Quick & Easy Access to Rt. 70, Rt. 270, Rt. 15 and Downtown Frederick
- Located in the Airport Overlay
- Public Water & Sewer Available
- Three International Airports within 45 minutes



ROCKY MACKINTOSH | OWNER / BROKER

5300 Westview Drive, Suite 302 Frederick, Maryland 21703 Email: rocky@macroltd.com Mobile: 301-748-5655 Phone: 301-698-9696 ext. 202 Fax: 301-698-9571

Land & Commercial Real Estate Services | www.macroltd.com



PRESENTING

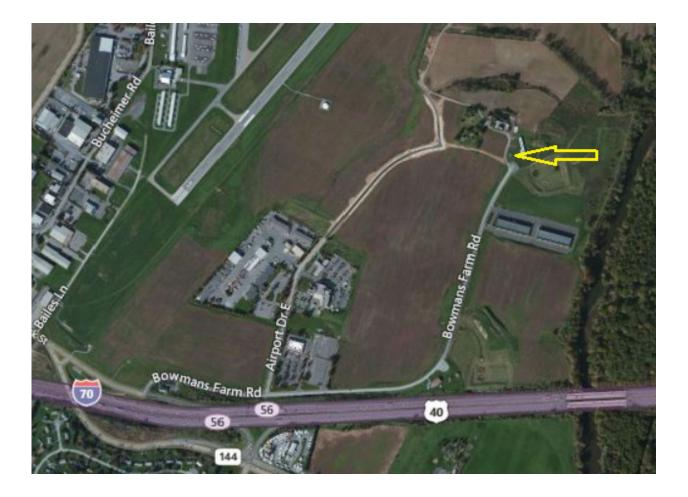
- **LOCATION:** Frederick Airpark Lot 15
- **LEGAL:** Tax Map 0422, Parcel 1071
- **ZONING:** Frederick City: M1— Light Industrial is intended to provide for offices and those industrial activities which do not require special measures to control odor, dust or noise and which do not involve hazardous materials and whose environmental impacts are contained within the property limits. Residential uses are not appropriate for this zone.
- **LOT SIZE:** Approx. 31.69 acres (gross) with approx 15 acres within the 100 year flood plain and 16.69 acres usable (net)
- **UTILITIES:** Public Water and Sewer
- **PRICE**: \$2,550,000

CONTACT: Rocky Mackintosh, Broker Mobile: 301-748-5655 Office: 301-698-9696 ext. 202 Email: rocky@macroltd.com

> **Steve Cranford, Commercial Sales and Leasing** Mobile: 301-788-4373 Office: 301-698-9696 ext. 207 Email: steve@macroltd.com

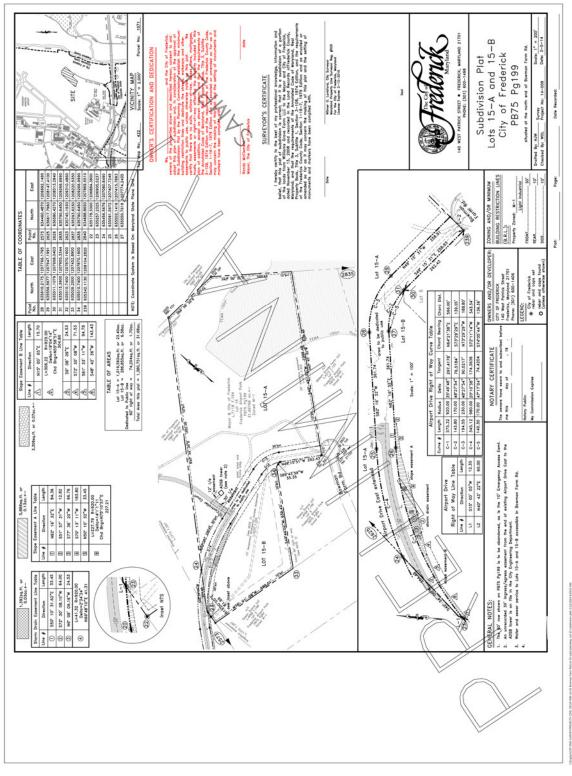


LOCATION MAP





PRELIMINARY SITE PLAN





FLOOD PLAIN





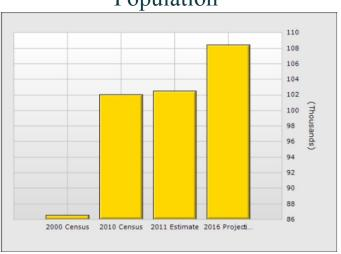
FOR SALE Frederick, Maryland 21701

DEMOGRAPHICS

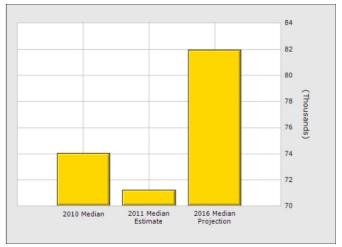
Radius	1 Mile		5 Mile		10 Mile	
Population						
2019 Projection	391		124,658		197,145	
2014 Estimate	369		118,252		187,039	
2010 Census	345		112,616		178,219	
Growth 2014 - 2019	5.96%		5.42%		5.40%	
Growth 2010 - 2014	6.96%		5.00%		4.95%	
2014 Population by Hispanic Origin	23		13,396		16,736	
2014 Population By Race	369		118,252		187,039	
White	258	69.92%	89,209	75.44%	150,769	80.61%
Black	87	23.58%	18,122	15.32%	20,767	11.10%
Am. Indian & Alaskan	1	0.27%	794	0.67%	979	0.52%
Asian	10	2.71%	6,323	5.35%	9,346	5.00%
Hawaiian & Pacific Island	0	0.00%	132	0.11%	164	0.09%
Other	13	3.52%	3,673	3.11%	5,014	2.68%
Households						
2019 Projection	164		47,138		72,456	
2014 Estimate	155		44,679		68,694	
2010 Census	146		42,570		65,506	
Growth 2014 - 2019	5.81%		5.50%		5.48%	
Growth 2010 - 2014	0.60%		3.02%		3.10%	
Owner Occupied	82	52.90%	29,709	66.49%	50,916	74.12%
Renter Occupied	73	47.10%	14,970	33.51%	17,777	25.88%
2014 Households by HH Income	157		44,679		68,693	
Income: <\$25,000	41	26.11%	5,483	12.27%	7,040	10.25%
Income: \$25,000 - \$50,000	30	19.11%	8,301	18.58%	11,290	16.44%
Income: \$50,000 - \$75,000	47	29.94%	9,058	20.27%	12,410	18.07%
Income: \$75,000 - \$100,000	12	7.64%	6,173	13.82%	9,771	14.22%
Income: \$100,000 - \$125,000	12	7.64%	5,714	12.79%	9,178	13.36%
Income: \$125,000 - \$150,000	6	3.82%	3,411	7.63%	6,031	8.78%
Income: \$150,000 - \$200,000	9	5.73%	4,097	9.17%	7,407	10.78%
Income: \$200,000+	0	0.00%	2,442	5.47%	5,566	8.10%
2014 Avg Household Income	\$60,006		\$91,316		\$102,419	
2014 Med Household Income	\$56,249		\$73,663		\$84,227	



DEMOGRAPHICS (CONTINUED)

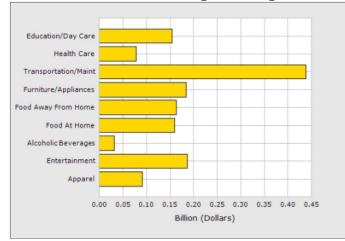


Population

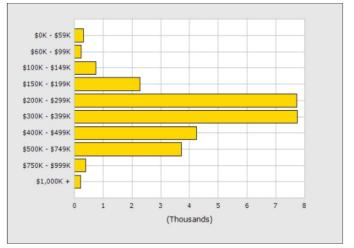


Median Household Income

Consumer Spending

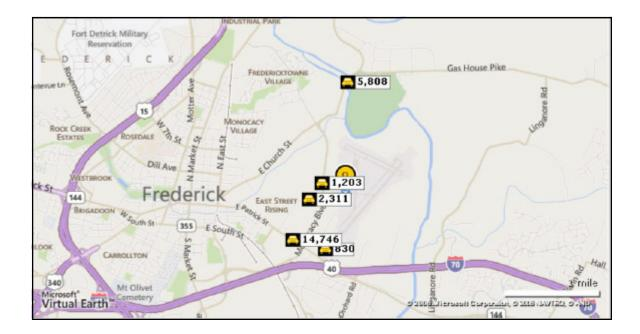


Median Home Values





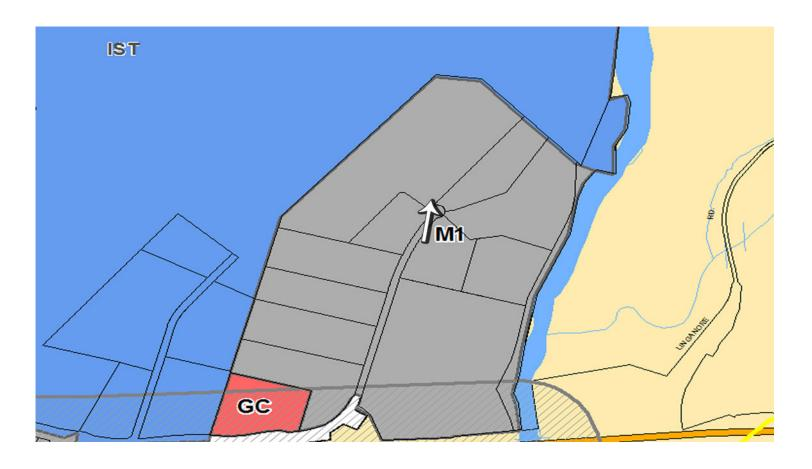
TRAFFIC COUNT



	Street	Cross Street	Cross Str Dist	Count Year	Avg Daily Volume	Volume Type	Miles from Subject Prop
1	Farm Ln	Hughes Ford Rd	0.13 SE	2012	1,203	MPSI	.26
2	Hughes Ford Rd	Monocacy Blvd	0.18 E	2007	2,311	AADT	.46
3	Bailes Ln	E Patrick St	0.11 SW	2012	830	MPSI	.81
4	E Patrick St	Davis Ave	0.03 SE	2012	14,746	MPSI	.89
5	Gas House Pike	Monocacy Blvd	0.11 NE	2012	5,808	MPSI	.98

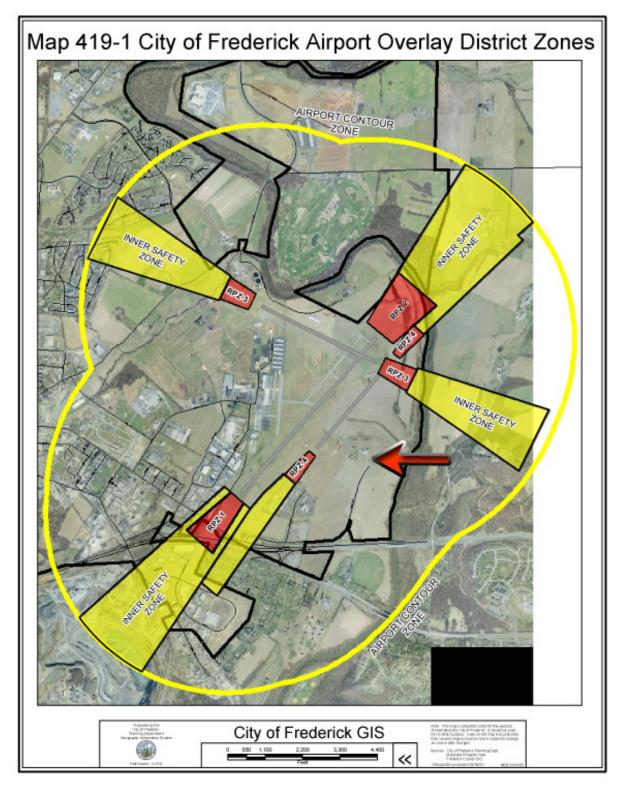


ZONING MAP





FOR SALE





ZONING

Frederick City Zoning- M1 (Light Industrial)

Light Industrial (M1)

The Light Industrial District (M1) is intended to provide for offices and those industrial activities which do not require special measures to control odor, dust or noise and which do not involve hazardous materials and whose environmental impacts are contained within the property limits. Residential uses are not appropriate for this zone.

Possible usage under zoning (permitted and some permitted use subject to site dev. plan approval) includes, but not limited to:

- Accessory Apartments
- Hotel, Motel, and Tourist Court
- Animal Care Services (including Grooming and Boarding)
- Automobile Filling Station •
- Automobile Sales and Service Center (Dealership)
- Automobile Sales Lot (New or Used)
- Boats & Marine Supplies
- Broadcasting, Recording Studio
- Building Supplies, Lumber •
- Appliance Repair
- Carpenter, Cabinetmaker
- Electrician
- General Building Contractor (with or without Outdoor Storage Areas)
- Heating, Air-Conditioning, Refrigeration
- Locksmith

- Plumber
- Pipe Fitter, Construction Equipment Fabricator
- Roofer
- Sheet Metal Shop
- Sign Contractor
- Utility Contractor
- Window, Glass, Mirror
- Building Tradesmen not Otherwise Listed
- Business Machines / Business Service Centers
- Car Wash
 - Commercial Use in Historic Structures
- Construction Equipment Sales, Service and Rental
- Electrical Systems Service
- Farm Machinery Rental, Sales & Service
- Farm Supplies & Hardware (including Landscape and Garden Supply Sales)
- Farmers Markets
- Financial Services (Bank,

Savings and Loan, Credit Union Office)

- Garden Center (including Sales of Trees, Shrubs, Garden Supplies)
- Industrial Equipment, Plumbing Supplies and Other Heavy Consumer Goods not Listed, Sales & Service, with Outdoor Storage
- Mobil Homes, Trailers, Recreational Vehicles
- Motorcycles, ATV's, Sales and Repair
- Offices, Business & Professional
- Offices, Regional (Bank, Savings and Loan, Credit Union, Insurance)
- Restaurant, General and/or Fast Food
- Stone Monuments (with or without Engraving)
- Continued Next Page



ZONING (CONTINUED)

- Taxidermy
- Tires, Batteries, Mufflers
- Truck Sales & Rental (over 1 Ton)
- Truck Wash
- Upholstery, Curtain, Drapery Service
- Used Merchandise Auction
- Vehicle Services, Auto Repair Shop
- Vehicle Services, Truck (over 1 Ton) Service and Repair Shop
- Veterinary Clinic/Hospital without Boarding
- Veterinary Clinic with Boarding
- Aircraft, Industrial Assembly Production
- Appliances, Assembly Production
- Automobile, Assembly Production
- Brick, Tile, Clay Products Manufacture
- Chemicals & Plastics Manufacturing and Processing
- Clothing, Cloth Goods Manufacturing and Processing
- Distilled Products, Manufacturing and Processing
- Electronic Components, Manufacturing and

Processing

- Electronic Equipment, Assembly Production
- Fabricated Metal Products,
 Manufacturing and Processing
- Food & Beverage Manufacturing
- Glass, Ceramic Products, Manufacturing and Processing
- Infectious Waste Disposal Service
- Janitorial Services
- Medical Laboratory
- Newspaper Printing
- Laboratories & Testing Offices in Conjunction with Scientific or Industrial Research & Development
- Laboratories, Testing, Manufacturing & Processing in Conjunction with Scientific or Industrial Research & Development
- Paint, Allied Product, Manufacturing and Processing
- Paper Product, Manufacturing and Processing
- Pharmaceutical, Cosmetic, Manufacturing and Processing

- Primary Metals, Foundries, Manufacturing and Processing
- Printing, Bulk Photo Processing, Blueprinting Services
- Solar Energy Products Manufacturing
- Textiles, Synthetic Fabrics
- Tools, Industrial Machinery, Mechanical Equipment
- Trucks, Trailers, and Other Vehicles, Industrial Assembly Production
- Vehicle Storage Yards (RVs, etc.)
- Wood Products
- Distribution Center, Freight Terminal
- Moving and Storage Facility
- Outdoor Storage of Construction Equipment, Generally
- Self Storage
- Storage Warehouse
- Storage Yards
- Trucking Offices and Storage, Repair Shop
- Adult Bookstore and/or Adult Entertainment Centers
- Conference Center
- Continued Next Page



ZONING (CONTINUED)

- Fairgrounds/Agricultural and Special Event Center
- Golf Course, Club & Driving Range
- Health Club or Spa
- Indoor Sports Complex
- Park
- Reception Facility
- Public Safety (Police, Fire,
 Ambulance)
 Ambulance

 Ambulance
- Public Storage Yards, Shops, Maintenance Areas
- Sheltered Workshop
- Vo-Tech, Trade Schools & Training Centers
- Bus Depot
- Heliport / Helistop
- Parking Lot, Parking Garage, Public/Private
- Truck Stop
- Communication Antenna on Existing City-Owned Water Towers, High Voltage Electric Transmission Towers and Existing Athletic Lighting Structures, over 60 FT in Height, on Public Land
- Communication Towers and Antennas
- Telecommunication Antennas Enclosed within an Existing Structure or Building Subject to Section 27-779
- Agricultural Production

- Agricultural Production & Support Functions, not Otherwise Mentioned
- Canning
- Commercial Kennel
- Dairy, Bottling
- Feed, Grain Mill
- Feed, Grain & Seed Sales
- Fertilizer Sales
- Greenhouse, Commercial
- Meat, Poultry Packing or Processing
- And More...