



FOR SALE - Custom Home Lot \$174,900 6600 South Clifton Road, Frederick, Maryland

- 6.7 + estate acre lot in an enclave of custom homes
- Perc test approved for conventional (not sand mound) septic system to support a 5 BR home
- Fully wooded site with mature poplars and oaks, a small stream meanders across the property.
- Elevated home site features a gentle slope ideal for a walkout basement with southern exposure.
- Serene location yet less than 1 mile to I-70 and 2 miles to major retail area.



DAVE WILKINSON | VICE PRESIDENT

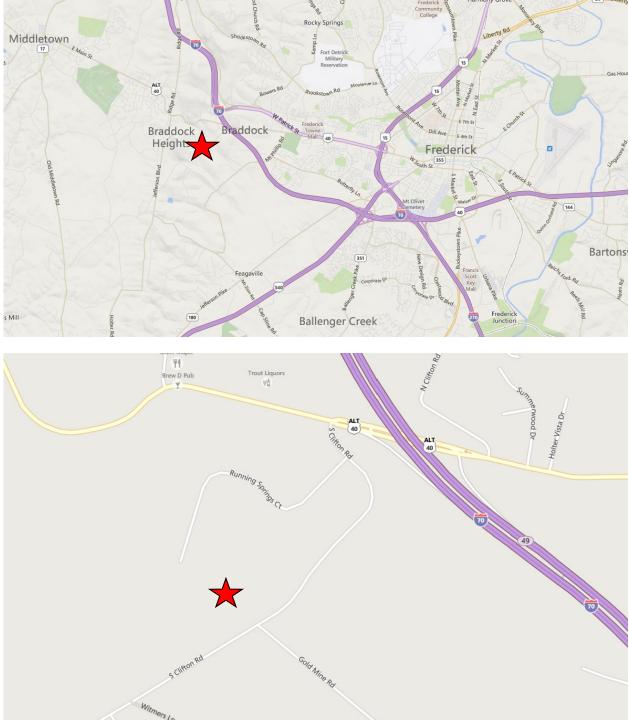
5300 Westview Drive, Suite 302 Frederick, Maryland 21703 Email: dave@macroltd.com Mobile: 301-748-5670 Phone: 301-698-9696 ext. 203 Fax: 301-968-9571

Land & Commercial Real Estate Services | www.macroltd.com



For Sale 6600 South Clifton Road Frederick, Maryland 21703

LOCATOR MAP



Disclaimer: Information obtained from sources deemed to be reliable. However, we make no guarantee, warranty or representation. Information, prices, and other data may change without notice.



Frederick, Maryland 21703

PHOTOS Custom homes on adjacent lots.



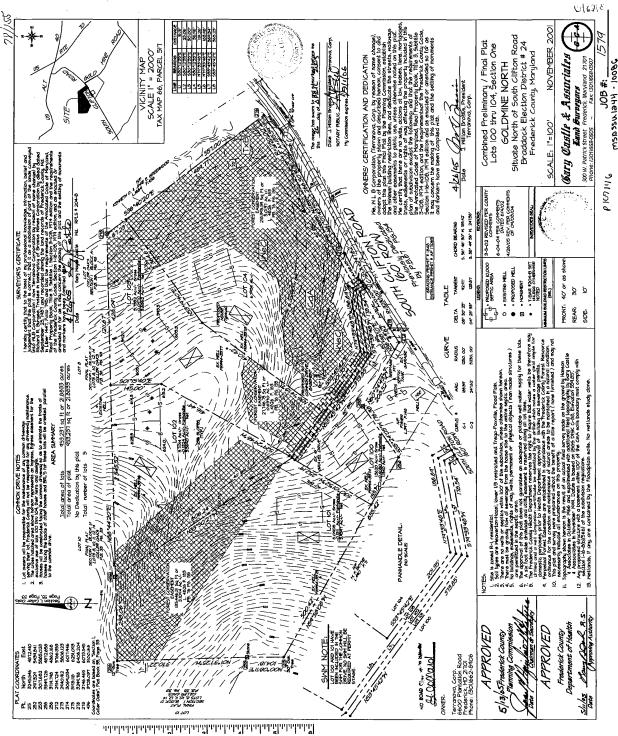


Disclaimer: Information obtained from sources deemed to be reliable. However, we make no guarantee, warranty or representation. Information, prices, and other data may change without notice.



For Sale 6600 South Clifton Road Frederick, Maryland 21703

PLAT

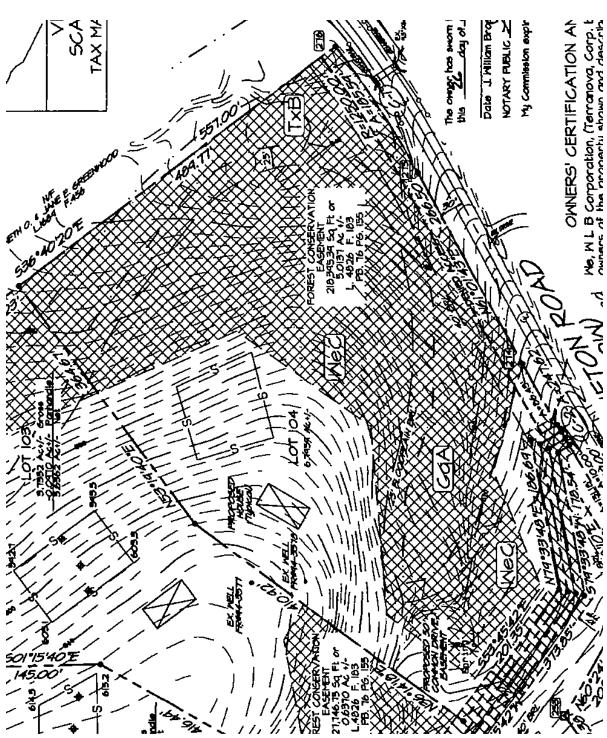


Disclaimer: Information obtained from sources deemed to be reliable. However, we make no guarantee, warranty or representation. Information, prices, and other data may change without notice.



For Sale ™ 6600 South Clifton Road Frederick, Maryland 21703

PLAT EXPANDED



Disclaimer: Information obtained from sources deemed to be reliable. However, we make no guarantee, warranty or representation. Information, prices, and other data may change without notice.



For Sale 6600 South Clifton Road Frederick, Maryland 21703

Well completion Report

BEA IS TO BE PUNCHED	WELL COMPLETION REFORM	COUNTY NUMBER 03-137
		FROM "PERMIT TO DRILL WELL"
TCO USE ONLY DATE WELL COMPLE	22 4/02 ²⁶	FR 94 3 5 73
DATE Received MM DO YY	3 (TO NEAREST FOOT)	28 29 30 31 32 33 34 35 36
8 13 15 2		
OWNER TERRA NOUR C	WY P BUS NAME TOWN FY	Ederick MD 21701
CTREET OB BEU (200	<u>ya</u>	LOT04
SUBDIVISION GelDMine Nouth	SECTION	C 3
WELL LOG	GROUTING ALCOTTE	UMPING TEST
Not required for driven wells	(Circle Appropriate Box) 44 44	
STATE THE KIND OF FORMATIONS PENETRATED, THEIR COLOR, DEPTH, THICKNESS AND IF WATER BEARING	TYPE OF GROTTING MATERIAL (Circle one)	HOURS PUMPED (nearest hour)
COLOR, DEPTH, THICKNESS AND IF WATCH BEAMING	CEMENT CM BENTONITE CLAY BC	
DESCRIPTION (Use additional sheats if needed) FROM TO bearing	NO. OF BAGS 46 13 NO. OF POUNDS 13 80	PUMPING RATE (gal. per min.)
	ANUTHE OF WATER 78	METHOD USED TO MEASURE PUMPING RATE Bucket
08 05	DEPTH OF GROUT SEAL (to nearest foot)	
F 30	from fz ft. to BOTTOM ft.	WATER LEVEL (distance from land surface)
5 35	48 (enter 0 if from surface)	BEFORE PUMPING
Soapsione	CASING RECORD	
30 402	types SIT CIO	WHEN PUMPING 400 tt.
Soap Store 5 30 Shate 30 402 -	appropriate STEE CONCRETE	
		TYPE OF PUMP USED (for test)
	Tatal depth	
Hit anote	MAIN ton (main) casing of main casing	C centrifugal R rotary O (des
	CASING top (main) casing of main casing TYPE (nearest foot)	C centrifugal H rotary O belc
120 3	Ph 6 - 34	I iet S submersible
	60 61 63 64 69	J jet 5 submerable
310	E OTHER CASING (if used) diameter depth (feet)	
	inch trom to 402,	PUMP INSTALLED
	C PL 4 10 12 X	DRILLER INSTALLED PUMP YES (CIRCLE) (YES or NO)
	1ª SLEEVE	THIS SECTION
	N 1	MUST BE COMPLETED FOR HEL TOTAL
	screen type SCREEN RECORD	TYPE OF PUMP INSTALLED 29 PLACE (A,C,J,P,R,S,T,O)
그는 말에 있는 것 같은 것 같은 것 같은 것을 했다.	or open hole STI BR HO	IN BOX 29.
	Insert STEEL BRASS DEEN	
	appropriate	(to nearest gallon) 31
	below PL 1011	PUMP HORSE POWER
		PUMP COLUMN LENGTH
	C 2 DEPTH (nearest fl.)	(nearest ft.)
NUMBER OF UNSUCCESSFUL WELLS:	12 10 29 402	CASING HEIGHT (circle appropriate bo:
yes 200		and enter casing riers
WELL HYDROFRACTURED		LAND SURFACE
CIRCLE APPROPRIATE LETTER.	23 24 26 30 32	36 (n+
A WELL WAS ABANDONED AND SEALED WHEN THIS WELL WAS COMPLETED	S	51 49 50 51
	R 38 59 41 45 4/	LOCATION OF WELL ON LOT
TEST WELL CONVERTED TO PRODUCTION	E SLOT SIZE 1 2 3	A ALL AND A A A A A A A A A A A A A A A A A A
WELL I NEREBY CERTIFY THAT THIS WELL HAS BEEN CONSTRUCTE ACORDANCE WITH COM ALL SOLAD "WELL CONSTRUCTION" IN CONFORMANCE WITH COM ALL CONTINUES TATED IN THE A CATIONED FEEL CATIONED FEEL HEREIN IS COURAGE AND COMPLETE TO THE BEST OF NOVEDBES	ND NO DIAMETER (NEAREST	BUILDING, SEPTIC TANKS, AND LES
ACCORDANCE WITH COMAR 26.04.04 "WELL CONSTRUCTION"	OF SCREEN 56 50	
CAPTIONED PERMIT, AND THAT THE INFORMATION PRODE	MY from to	(MEASUREMENTS TO WELL)
		83 410 Sen
DRILLERS LIC. NO.1 MS DC 25	GRAVEL PACK	· []
1 to Reveal	I GRAVEL PACK	- al w with
TRILLERS SIGNATURE (MUST MATCH SIGNATURE ON APPLICATION)	MDE USE ONLY (NOT TO BE FILLED IN BY DRILLER)	1- 22 57 5
	(NOT TO BE FILLED IN BY DIRECTION W Q	
		0
TI	70 72 74 75	
Sinc our Linitotit (and states from parmittee)	TELESCOPE LOG INDICATOR OTHER DA	
DENV-CR97		

Disclaimer: Information obtained from sources deemed to be reliable. However, we make no guarantee, warranty or representation. Information, prices, and other data may change without notice.